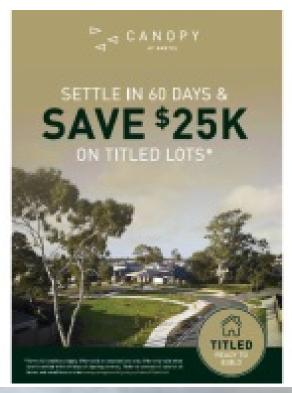
Canopy at Amstel

House and Land Starting from: \$556,000 Bed: 0 - 4 Bath: 0 - 2 Car: 0 - 2





Be part of an established community with only \$10K* Deposit on Land!





We are excited to announce that our newest offering of land is now selling!

With limited lots remaining now is the time to join this much sought after residential community. Build your dream home in an established community with access to existing shops, eateries, quality education and more all within arm's reach.

Canopy at Amstel offers a unique tranquil natural setting within a family friendly, welcoming environment.

Offering the perfect blend of new amenity and the convenience of an established community, Canopy at Amstel is the perfect place to grow with your family and build your forever home.

Perfectly positioned in Cranbourne, stay close to the amenities you need to live a comfortable lifestyle, with supermarkets, eateries, quality education and more a...





Rahul Malik

M7 Real Estate - Director

M +61 0477013797

E rahul@mseven.au

Canopy at Amstel

Address: **48 Snead Boulevard,Cranbourne,Vic 3977** Expected Completion: **Contact us** Project Size: **Contact us** Type: **House and Land** Project Status: **Contact us**



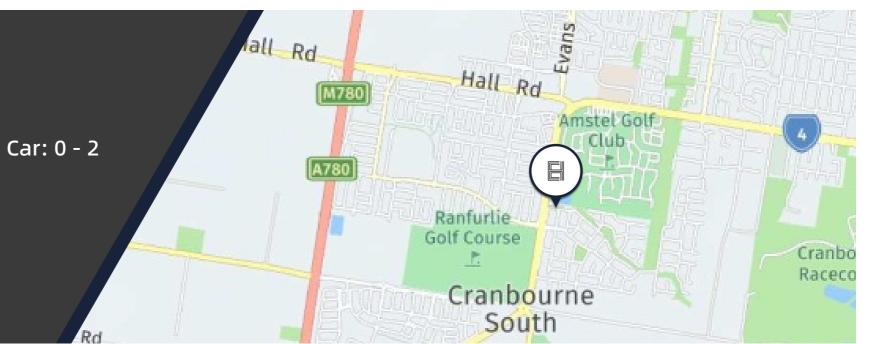
More Renders

All pictures shown are for illustration purpose only. Floorplans are not meant to be scaled. Availability, AUD or CNY pr (bases on BOC exchange rate) displayed is correct at the time this poster was prepared. No financial or legal advice provided.

Canopy at Amstel

House and Land Starting from: \$556,000 Bed: 0 - 4 Bath: 0 - 2 Car: 0 - 2

Address: 48 Snead Boulevard,Cranbourne,Vic 3977 Suburb: Cranbourne North Location: Melbourne South East



Educations

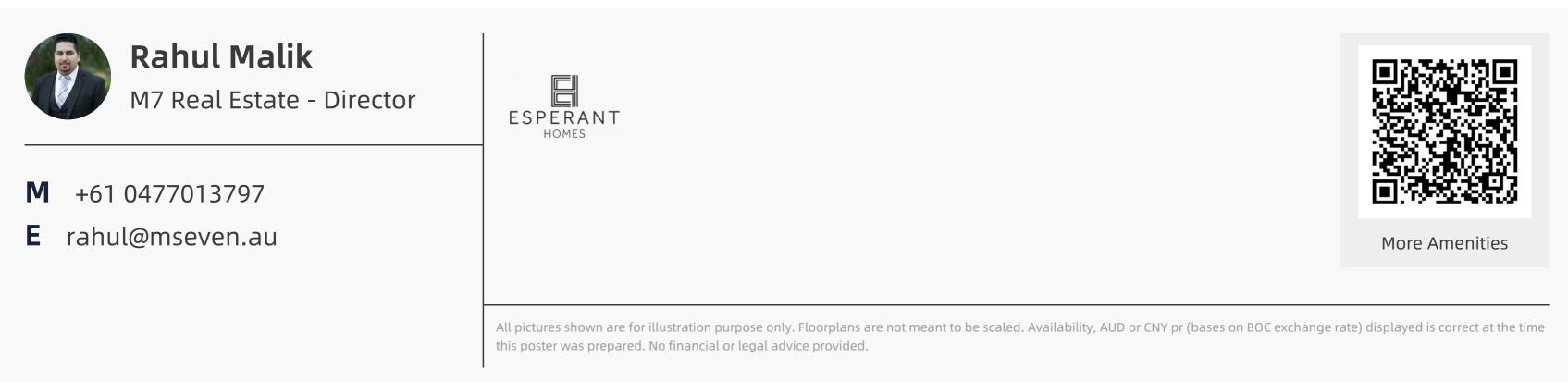
econdary School Non-government TOP 12% ICSEA 1073			
ransportations			
Amstel Golf Club/Cranbourne-Frankston Rd (Cranbourne)	0.54 KM		
St Peters College/Cranbourne-Frankston Rd (Cranbourne)	0.6 KM		
Brookland Greens BVD/Cranbourne-Frankston Rd (Cranbourne)	0.63 KM		
Rock Daisy Dr/Everlasting BVD (Cranbourne West)	0.67 KM		
Cherryhills Dr/Sladen St (Cranbourne)	0.89 KM		
April Marie Swimwear	0.47 KM		
Oporto	0.55 KM		
	0.55 KM		
Smokin' Joe's Pizza and Grill			
Smokin' Joe's Pizza and Grill KFC	0.57 KM		
KFC	0.57 KM		
KFC St Peter's College	0.57 KM 0.61 KM		

Cranbourne North demographics

Population	117,143	33	
Cranbourne No	Total	Median Age	
Famliy	31,137	1.1	dren
Cranbourne No	Total	Average Chil	
People	51%	34.8%	d
Cranbourne No	Married	Never Marrie	
Laguage	6% (7030)	3% (3473)	2.3% (2641)
Cranbourne No	Punjabi	Hazaraghi	Sinhalese

Cranbourne North Housing Statistics

Type Cranbourne No	6,851 Own Outright	8,563 Rented	19,888 With Loans
Vehicle Cranbourne No	10,188 Only 1	16,386 2 Cars	8,424 3 Cars or more
Occupation Cranbourne No	96.1% Occupied	3.9% Unoccupied	
		•	
Cranbourn	e North (Culture	
Cranbourn Australian	e North (Culture	25.8% (30256)
	e North (Culture	25.8% (30256) 25.8% (30217)
Australian	9.7% (1140		
Australian English			



Canopy at Amstel

House and Land Starting from: \$556,000 Bed: 0 - 4 Bath: 0 - 2 Car: 0 - 2

Address:48 Snead Boulevard,Cranbourne,Vic 3977 Suburb:Cranbourne North Location:Melbourne South East



Featured Units	Lot/Unit	Туре	Price	Size	Storeys	Status
14 1457 352m ² 14 14 353m ² 14 14 353m ² 14 14 353m ² 14 14 353m ² 14 14 353m ² 14 14 353m ² 14 14 353m ² 14 353m ² 14 35 353m ² 14 35 353m ² 14 35 353m ² 14 35 35 35 35 35 35 35 35 35 35 35 35 35	Lot 1455 Stanley 27	Bed: 4 Bath: 2 Car: 2	\$838,046	Land: 353sqm House: 246.46sqm	Single Storey	Available



Rahul Malik M7 Real Estate - Director

M +61 0477013797

E rahul@mseven.au

ESPERANT HOMES



More Floorplans

All pictures shown are for illustration purpose only. Floorplans are not meant to be scaled. Availability, AUD or CNY pr (bases on BOC exchange rate) displayed is correct at the time this poster was prepared. No financial or legal advice provided.